



Broadleaved tree
 Running water
 Neutral grassland - semi-improved
 Cultivated/disturbed land - amenity grassland

 Project Name:
 Nature P.O.S.itive

 Client:
 Charnwood Borough Council

 Figure No:
 Figure 1

 Date:
 O4.03.2021

 Title:
 AGS345, AGS346 Land off Bramcote Road, Loughbrough

 Value
 View Pioneer Environment



- Broadleaved tree
 Hedge with trees species-poor
 Neutral grassland semi-improved
 - Cultivated/disturbed land amenity grassland



ame:	Nature P.O.S.itive
	Charnwood Borough Council
):	Figure 2
2021	Title: AGS408 Land off Allendale Road Loughbrough
	Pioneer Environment



'Contains Ordnance Survey data \odot Crown copyright and database right 2018'.

- Broadleaved tree
- ⊢ + + + Hedges: Introduced shrub
- Hedge with trees species-poor
- SI Neutral grassland semi-improved
- Cultivated/disturbed land amenity grassland

Ν

Project Name: Nature P.O.S.itive Charnwood Borough Council Figure 3 Title: AGS127 Garland Rothley Pioneer Environment

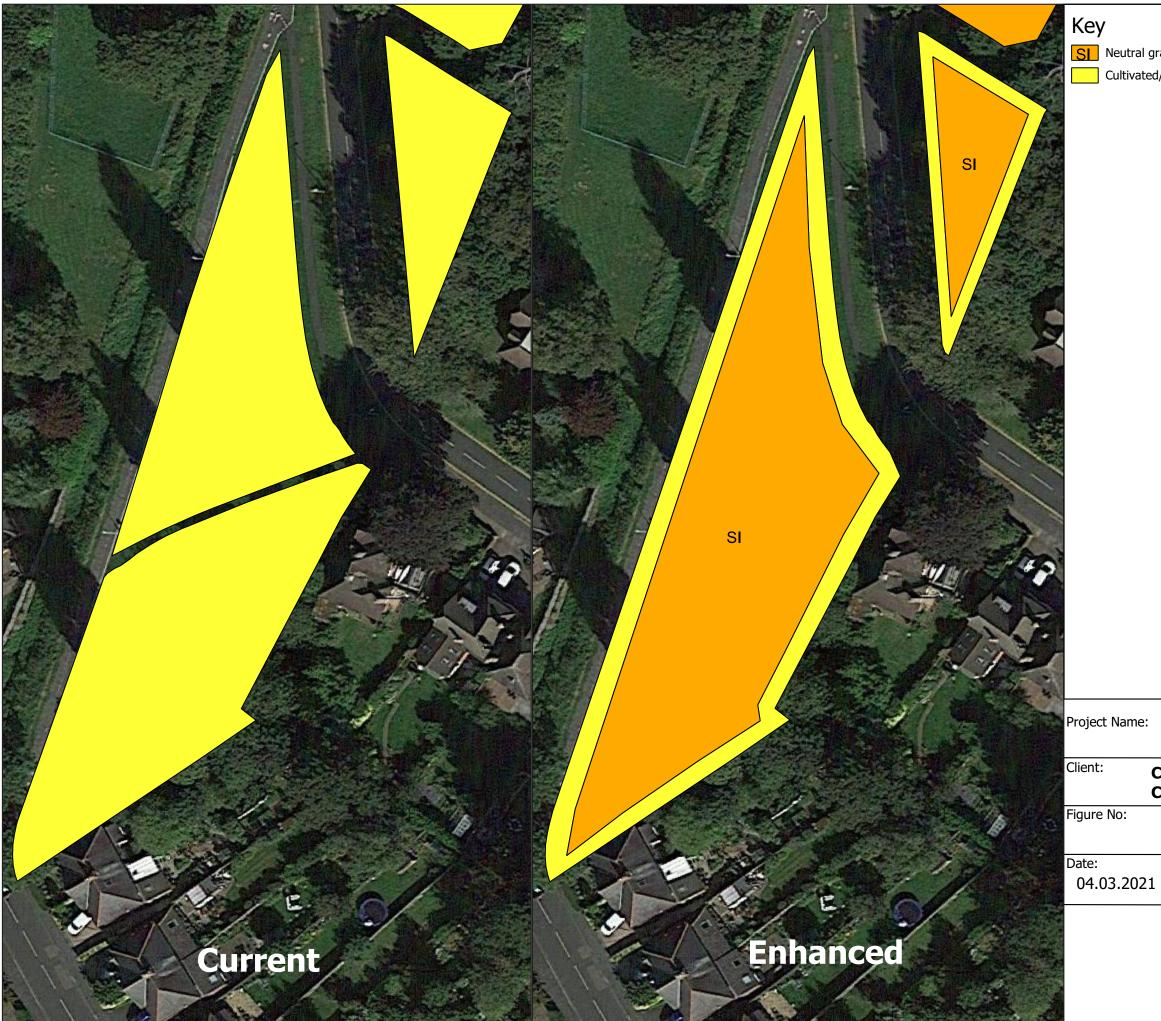


У
Broadleaved tree
Built Environment: Buildings/hardstanding
Broadleaved woodland - plantation
Scrub - scattered
Neutral grassland - semi-improved
Cultivated/disturbed land - amenity grassland



ject Name:	Nature P.O.S.itive
ent:	Charnwood Borough Council
ure No:	Figure 4
te: 4.03.2021	Title: AGS163 Land north of Maxwell Drive, Loughbrough
	Pioneer Environment





'Contains Ordnance Survey data © Crown copyright and database right 2018'.

SI Neutral grassland - semi-improved Cultivated/disturbed land - amenity grassland



Project Name: Nature P.O.S.itive Client: Charnwood Borough Council Figure No: Figure 6 Date: Title: AGS341, AGS339, AGS340 Land adjacent to Holt Dr and Woodbrook Way, Loughbrough Voodbrough



'Contains Ordnance Survey data Crown copyright and database right 2018'.

SI Neutral grassland - semi-improved Cultivated/disturbed land - amenity grassland

> **↑** N

ame:	Nature P.O.S.itive
	Charnwood Borough Council
):	Figure 7
2021	Title: AGS105 Land off Wolsey Way, Syston
	Pioneer Environment





Project Name: Nature P.O.S.itive Client: Charnwood Borough Council Figure No: Figure 8 Date: Title: AGS347 Epinal Way, Loughbrough 04.03.2021 Title: AGS347 Epinal Way, Loughbrough



Ν

	Nature P.O.S.itive
ame:	
	Charnwood Borough Council
):	Figure 9
2021	Title: AGS030 Collingwood Drive, Sileby
	Pioneer Environment



> **↑** N

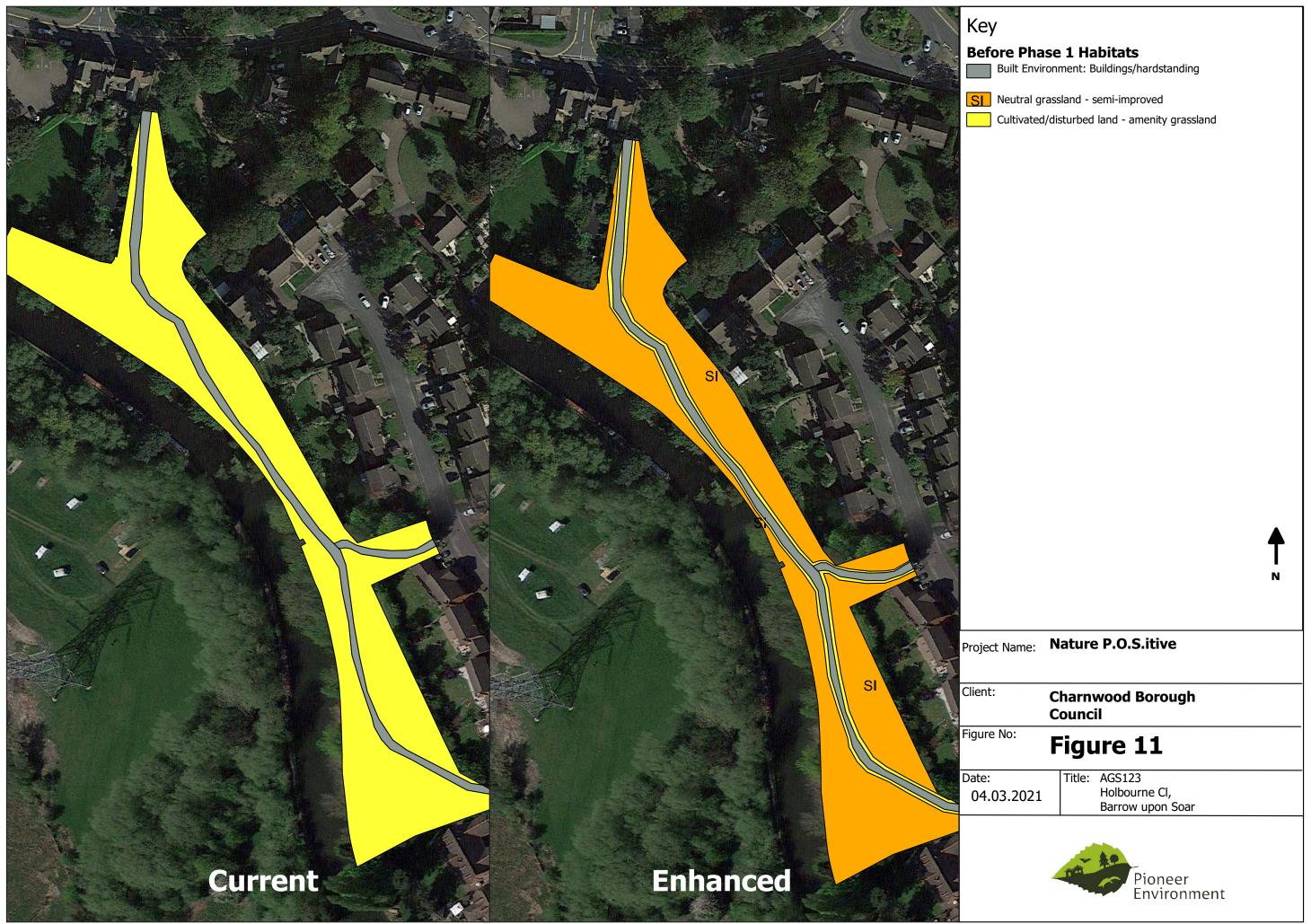
 Project Name:
 Nature P.O.S.itive

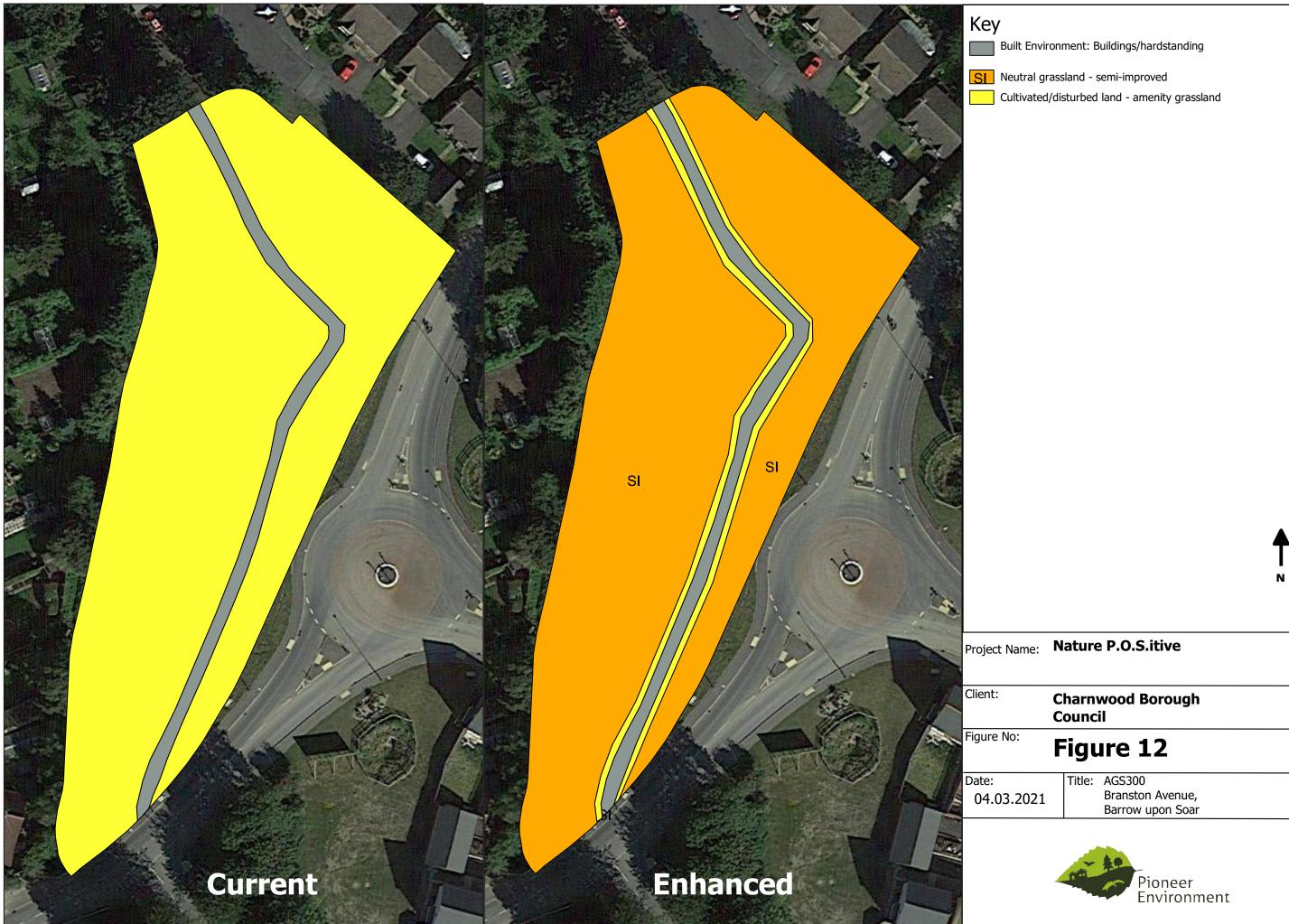
 Client:
 Charnwood Borough Council

 Figure No:
 Figure 10

 Date:
 Title: AGS465 Greedon Rise, Sileby

 04.03.2021
 Title: AGS465 Greedon Rise, Sileby







↑ N



'Contains Ordnance Survey data © Crown copyright and database right 2018'.

Cultivated/disturbed land - amenity grassland Ν Project Name: Nature P.O.S.itive Charnwood Borough Council Figure 14 Title: AGS414 Fishpool Way, Barrow upon Soar Pioneer Environment



'Contains Ordnance Survey data © Crown copyright and database right 2018'.



'Contains Ordnance Survey data © Crown copyright and database right 2018'.

Built Environment: Buildings/hardstanding

Cultivated/disturbed land - amenity grassland SI Poor semi-improved grassland



Project Name: Nature P.O.S.itive

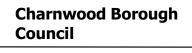


Figure 16

Title: AGS074 Rothley Sports and Social Centre, Rothley

